CACHE COUNTY COUNCIL December 09, 2008

AGRICULTURAL SUBDIVISIONS - Ordinance No. 2007-05 (NO ACTION TAKEN)
APPOINTMENT – Chambers, Brian-Logan/Cache Airport Board1
APPOINTMENT – Israelsen, Clark-Fairgrounds Advisory Board1
APPOINTMENT – Lemon, M. Lynn-Fairgrounds Advisory Board
APPOINTMENT – Stones, Tamra-Fairgrounds Advisory Board1
APPOINTMENT – Yeates, Cory-Fairgrounds Advisory Board1
BUDGET – Open 2008-Public Hearing-December 09, 2008-6:00 p.mResolution No. 2008-33
CCCOG – Resolution No. 2008-34-Approving Recommendations from Cache County Council of Governments for Road Projects
CHAMBERS, BRIAN – Appointment-Logan/Cache Airport Board
COUNTY COUNCIL CHRISTMAS DINNER PARTY6
DEEP SPRING SUBDIVISION – Reconsideration (NO ACTION TAKEN)
ESTANCIA SUBDIVISION PHASE I, PHASE II, PHASE III – Final Plat Approval (NO ACTION TAKEN)
EXECUTIVE SESSION – Consideration of Property Tax Abatement on Commercial Property
FAIRGROUNDS ADVISORY BOARD – Appointments-Israelsen, Clark; Lemon, M. Lynn; Stones, Tamra; Yeates, Cory
FINAL PLAT APPROVAL – Estancia Subdivision Phase I, Phase II and Phase III
FINAL PLAT APPROVAL – The Hideout at Scare Canyon
ISRAELSEN, CLARK – Appointment-Fairgrounds Advisory Board
LEMON, M. LYNN – Appointment-Fairgrounds Advisory Board1
LOGAN/CACHE AIRPORT BOARD – Appointment-Chambers Brian 1
ORDINANCE NO. 2007-05 – Agricultural Subdivisions (NO ACTION TAKEN)
PROPERTY TAX ABATEMENT – Commercial-Executive Session
PUBLIC HEARING – December 09, 2008-6:00 p.mOpen 2008 Budget
RECOGNITION – Gibbons, Darrel; Hansen, John

RESOLUTION NO. 2008-33 – Adjustments to 2008 Budget	4
RESOLUTION NO. 2008-34 – Approving Recommendations from Cache County Council of Governments (CCCOG) for Road Projects	6
RIVERS – Wild and Scenic designation	2
SCARE CANYON – The Hideout at-Final Plat Approval	5
STONES, TAMRA – Appointment-Fairgrounds Advisory Board	1
THE HIDEOUT AT SCARE CANYON – Final Plat Approval	5
YEATES, CORY – Appointment-Fairgrounds Advisory Board	1

CACHE COUNTY COUNCIL MEETING December 09, 2008

The Cache County Council convened in a regular session on December 09, 2008 at 5:00 p.m. in the Cache County Council Chamber at 199 North Main, Logan, Utah.

ATTENDANCE:	
Chairman:	John Hansen
Vice Chairman:	H. Craig Petersen
Council Members:	Brian Chambers, Darrel Gibbons, Kathy Robison, Gordon Zilles &
	Cory Yeates
County Executive:	M. Lynn Lemon
County Clerk:	Jill N. Zollinger
County Attorney:	N. George Daines

<u>The following individuals were also in attendance:</u> Jeff Gilbert, Sharon L. Hoth, John Lewis, Zan Longstroth, Todd Morrill, Dave Nielsen, Mark Nielsen, Pat Parker, Josh Runhaar, Auditor Tamra Stones, Barry Swartz, Jason Wooden, Walt Young, Lynn Zollinger, **Media:** Charles Geraci (Herald Journal).

OPENING REMARKS AND PLEDGE OF ALLEGIANCE

Council member Gibbons gave the opening remarks and led those present in the Pledge of Allegiance.

REVIEW AND APPROVAL OF AGENDA

The agenda was approved with the Item 10b (*Final Plat Approval-Shadow Mountain Ranches*) removed.

REVIEW AND APPROVAL OF MINUTES

ACTION: Motion by Council member Yeates to approve the minutes of the November 11, 2008 Council Meeting as written. Gibbons seconded the motion. The vote was unanimous, 7-0.

REPORT OF THE COUNTY EXECUTIVE: M. LYNN LEMON

APPOINTMENTS: Brian Chambers Cory Yeates M. Lynn Lemon Tamra Stones Clark Israelsen Logan/Cache Airport Board Fairgrounds Advisory Board Fairgrounds Advisory Board Fairgrounds Advisory Board Fairgrounds Advisory Board

ACTION: Motion by Council member Gibbons to approve the recommended appointments. Zilles seconded the motion. The vote was unanimous, 7-0.

WARRANTS: There were no warrants.

OTHER ITEMS

- Wild and Scenic Rivers designation Executive Lemon indicated there will be a decision announced December 10, 2008 on the Wild and Scenic Rivers Suitability Study that will have ten rivers listed in Utah, but none will be in the Cache district.
- Executive Session Consideration of Property Tax Abatement on Commercial Property

ACTION: Motion by Council member Yeates to adjourn to an Executive Session to discuss property tax abatement for commercial property. Robison seconded the motion. The vote was unanimous, 7-0.

The Council moved to an Executive Session at 5:07 p.m.

The Council returned to the Council meeting at 5:13 p.m.

ACTION: Motion by Council member Yeates to accept the tax abatement request for a piece of commercial property as discussed in Executive Session. Robison seconded the motion. The vote was unanimous, 7-0.

ACTION: Motion by Council member Yeates to close the Executive Session. Zilles seconded the motion. The vote was unanimous, 7-0.

The Council adjourned from Executive Session at 5:15 p.m.

PENDING ACTION

- □ Ordinance No. 2007-05 Agricultural Subdivisions (NO ACTION TAKEN)
- Final Plat Approval Estancia Subdivision Phase I, Phase II and Phase III Runhaar said the Planning Commission originally proposed a recommendation to do a series of improvements on the southern route to this subdivision, but the Council thought 7800 North – the northern route – would be more likely to be used. Runhaar said the improvements on the northern route would be easier for the county to accomplish as they are already on the capital improvement plan for the county. Runhaar noted that staff recommends approval with stipulations particularly concerning roads.

Robison asked what the fire department's recommendations are? Runhaar said hard surface road and the ability to turn around were required by the fire department.

Zilles asked if this twisty and narrow road is safe for public travel? Engineer Lynn Zollinger responded that once improvements are made to reasonable standards with the deficiencies addressed, it will be safe. Zilles asked if Zollinger is comfortable with Runhaar's recommendations? Zollinger said he is comfortable with the south route, but doesn't know the north route as well, but the north route does have problems with a railroad crossing and the intersection at Highway 91. Either route has problems, but if a standard is observed in the improvement of either roadway, it would be deemed a reasonable facility. Cache County Council 12-09-2008

Chambers noted this is prime agricultural land and asked what the cost is to Cache County to facilitate roads, etc. for development? Runhaar said a study in the late 90's indicated that farmland requires \$.15 - \$.25 for services for every \$1.00 collected and residential development costs \$1.20 for services for every \$1.00 collected. The county pays one-third of the cost and Class B funds pay two-thirds of the cost to maintain roads. The road has currently been maintained as a gravel road and when it is paved, the Class B reimbursement will be more.

Runhaar said the developer is willing to pay almost all the cost of improvements for the southern route.

Gibbons asked how many adjoining parcels are pre-1970 parcels?

Runhaar said most of them are and there is the eventual possibility of at least eighty to ninety homes.

Robison said she noticed the fire department has recommended fire protection mechanisms and asked if that is a part of the developer's plan? Runhaar said there is not a specific fire protection mechanism in place. Robison said this is a subdivision that definitely needs some kind of fire suppression in place. This subdivision is so far out it is sprawl at its worst. Robison said the documents indicate it is 3.7 miles from the Smithfield Fire Station.

Zilles agreed with Robison and asked Attorney Daines what recourse the Council has?

Daines replied that the county needs to complete the subdivision ordinance to address situations such as this. Under the current system it is an administrative decision and there are administrative issues with this development such as fire suppression that Council member Robison raised. Whether the roadway is suitable is an administrative issue. The Council must base its decision on administrative concerns. The Council can require two improved suitable routes and the developer may say it is cost prohibitive. The Council can respond that is the result of being so far out, the developer can't afford to put the services needed to the subdivision.

Gibbons expressed concern over the potential for continued growth in the area and the need for water and waste systems.

Chambers said this area has been agricultural forever and farm equipment is on the road all the time and wondered how residents of this subdivision will cope with that problem.

Lemon said the difficulty the Zoning Office has is that applicants are following the ordinance. Lemon said he originally recommended having the developers improve the north road rather than the south route, but the road superintendent looked at both routes and said it would be less costly to the county for the county to improve the north route and the developers to improve the south route. Lemon asked Runhaar to look into the possibility of asking the developers to improve both the northern and southern routes. Runhaar said the county has never required two accesses to other chained subdivisions.

Cache County Council 12-09-2008

Zilles said he believes fire sprinklers should be required and a good county-standard road as well. Zilles noted he is concerned with personal property rights, but is this too far out? Is it too expensive?

Lemon said he struggles with mandating fire sprinklers and favors recommending and allowing the buyers to decide whether to build with sprinklers.

Runhaar said the developer has indicated he will agree to mandated fire sprinklers.

Tape 1, Side B

Gibbons said he would agree to the mandate for fire sprinklers in this instance.

Yeates asked if there are 66-feet right-of-ways on all the roads in the area? Lemon and Runhaar said 6600 North has a 20 feet wide paved surface. Daines asked how the Council can justify a subdivision of fifteen homes with the access road only 20 feet wide? Daines said the county requires roads be 66 feet wide to subdivisions. Runhaar said he is still working with Attorney Swink to determine what the right-of way width is on 6600 North. Daines asked that the Council give him time to give them a legal opinion on the required road width.

ACTION: Motion by Council member Yeates to table the Final Plat Approval – Estancia Subdivision Phase I, Phase II and Phase III – pending a legal opinion concerning the road width due to safety concerns. Gibbons seconded the motion. The vote was unanimous, 7-0.

PUBLIC HEARINGS, APPEALS AND BOARD OF EQUALIZATION MATTERS

PUBLIC HEARING: DECEMBER 09, 2008-6:00 P.M. - OPEN 2008 BUDGET

ACTION: Motion by Council member Yeates to open the Public Hearing – Open 2008 Budget. Robison seconded the motion. The vote was unanimous, 7-0.

Chairman Hansen opened the public hearing and asked Executive Lemon to review the adjustments to the 2008 budget. (See Attachment 1 to Resolution No. 2008-33)

Chairman Hansen invited public comment. There was none.

ACTION: Motion by Council member Yeates to close the Public Hearing – Open 2008 Budget. Robison seconded the motion. The vote was unanimous, 7-0.

INITIAL PROPOSAL FOR CONSIDERATION OF ACTION

• Resolution No. 2008-33 – Adjustments to 2008 Budget

(Attachment 1)

ACTION: Motion by Council member Gibbons to waive the rules and approve Resolution No. 2008-33 – Adjustments to 2008 Budget. Robsion seconded the motion. The vote was unanimous, 7-0.

PENDING ACTION

Reconsideration – Deep Spring Subdivision – Runhaar said the Deep Spring Subdivision was sent back to staff for additional discussion on the road. There are washout and sedimentation problems with the road and culvert. Engineer Zollinger estimated it will cost \$85,000.00 to \$100,000.00 to improve the road and the developer will pay half of those costs.

Lemon said that because this road leads to a trailhead used by the public there is some justification to improve the road.

Runhaar stated the portion of the road in Mendon does not meet county standards. The county currently maintains and plows the road up to the proposed subdivision's boundary.

Daines reminded the Council there must be an adequate public road to a subdivision and if there is not an adequate road, the Council does not have to approve the application.

Lemon indicated the county has approved other five-lot subdivisions that this road accesses.

Gibbons said the bridge in Mendon is only 18 feet wide and until the bridge width problem is resolved, the Council cannot approve the subdivision.

Jason Wooden, representing the developer, said the bridge in Mendon has a stop sign just beyond the bridge so it is not a safety problem. The engineer's report estimated the subdivision has the potential of a 10% - 20% increase in traffic which is a small increase. Wooden said this is a win-win situation for the county. The road needs improvement and the developer will provide fifty percent of the funds for the needed improvements.

ACTION: Motion by Council member Gibbons to recommend zoning staff meet with Mendon City, the developer and the Cache County Road Engineer and return within 90 days to the Council with a resolution of the bridge problem and a cost estimate. Zilles seconded the motion. The vote was unanimous, 7-0.

Petersen asked what the substance of the discussion was when this subdivision went before the Planning Commission? Runhaar said the engineer had not reviewed the road at that time so the Commission was not aware of the road problems. In reply to Petersen's query, Runhaar said the Estancia Subdivision passed the Planning Commission with one opposing vote. The Deep Spring Subdivision was forwarded with a unanimous recommendation from the Planning Commission. Petersen noted that the Commission is not making the same kind of considerations as the Council. Runhaar said capital improvement decisions, such as on the Estancia subdivision, cannot be made by the Planning Commission so they forwarded it to the Council for discussion. The Deep Spring request did not have capital improvement questions because the Commission did not know the extent of the issue.

INITIAL PROPOSAL FOR CONSIDERATION OF ACTION

• Final Plat Approval – The Hideout at Scare Canyon – A 49-lot subdivision in the

Cache County Council 12-09-2008

FR-40 Zone for seasonal dwellings. Runhaar noted that even without a clustering option in the FR-40 zone, the developer has done an excellent job of grouping the homes as much as possible within the 40 acre requirement. The access will be from Rocky Ridge Road. There has been some discussion as to whether the access is via a private or a public road. Daines said the owners of the development have a private road and the project can proceed with a private or a public road for access. Runhaar said because this is a mountain development the fire department only requires turnouts of twenty feet at key points along the road. A non-potable water source of 1,000 gallons will be located at each cabin site to double for sewage disposal and fire protection. Keys to the security gates will be provided to the Fire Department and Division of Wildlife Resources.

(Attachment 2)

ACTION: Motion by Council member Chambers to waive the rules and approve the Final Plat for The Hideout at Scare Canyon. Robison seconded the motion. The vote was unanimous, 7-0.

Tape 2, Side A

 <u>Resolution No. 2008-34 – Approving Recommendations from Cache County</u> <u>Council of Governments for Road Projects</u> – Lemon said the three recommended CCCOG projects are addressed in this resolution, and the funding method will be addressed at the January 13, 2009 Council meeting.

Gibbons indicated this resolution says the Council is committed to the three projects, funding will be put in place later and the cities can move forward with the projects.

(Attachment 3)

ACTION: Motion by Vice Chairman Petersen to waive the rules and approve Resolution No. 2008-34 – Approving Recommendations from Cache County Council of Governments for Road Projects. Robison seconded the motion. The vote was unanimous, 7-0.

OTHER BUSINESS

 <u>Cache County Council Christmas Dinner Party</u> – Parker confirmed the Council Christmas party is December 16, 2008 at 6:00 p.m. at Blackstone.

COUNCIL MEMBER REPORTS

Brian Chambers said he has told the property owners in the 5400 North area to expect a letter in January and asked Executive Lemon if he would see that is accomplished. Chambers believes there may be a resolution to the problem.

Darrel Gibbons said several people have commented that in light of the contribution of Cache County to the Ice Center, the public hours are very stingy and at extremely inconvenient times. Gibbons asked Petersen to address that issue in the coming year. Petersen said he would prefer to invite a representative from the Ice Center to a Council meeting and pose the question to him/her.

Cache County Council 12-09-2008

OTHER BUSINESS

 Service Recognition - Executive Lemon presented gift baskets to Chairman John Hansen and Council member Darrel Gibbons in appreciation of their service to the county.

ADJOURNMENT

The Council meeting adjourned at 6:55 p.m.

ATTEST: Jill N. Zollinger County Clerk APPROVAL: John A. Hansen Chairman

BUDGET INCREASE

RESOLUTION NO. 08- <u>33</u>

A RESOLUTION INCREASING THE BUDGET APPROPRIATIONS FOR CERTAIN COUNTY DEPARTMENTS.

The Cache County Council, in a duly convened meeting, pursuant to Sections 17-36-22 through 17-36-26, Utah Code Annotated, 1953 as amended, finds that certain adjustments to the Cache County budget for 2008 are reasonable and necessary; that the said budget has been reviewed by the County Auditor with all affected department heads; that a duly called hearing has been held and all interested parties have been given an opportunity to be heard; that all County Council has given due consideration to matters discussed at the public hearing and to any revised estimates of revenues; and that it is in the best interest of the County that these adjustments be made.

NOW THEREFORE, it is hereby resolved that:

Section 1.

The following adjustments are hereby made to the 2008 budget for Cache County:

see attached

Section 2.

Other than as specifically set forth above, all other matters set forth in the said budget shall remain in full force and effect.

Section 3.

This resolution shall take effect immediately upon adoption and the County Auditor and other county officials are authorized and directed to act accordingly.

This resolution was duly adopted by the Cache County Council on the 9th day of December, 2008.

ATTESTED TO:

CACHE COUNTY COUNCIL

ohn A. Hansen, Chairman Jill N. Zollinger, Cache County

10-4112-230	10-4112-110	ACCOUNT					10-38-90000	10-38-40000	10-36-51000	10-36-50000	10-36-10000	10-35-14000	10-35-10000	10-34-26101	10-34-26100	10-34-23800	10-34-23600	10-34-23400	10-34-23300	10-34-23200	10-34-23050	10-34-22101	10-34-21000	10-34-11000	10-33-71000	10-33-70000	10-33-12150	10-33-12000	10-33-11200	10-31-90000	ACCOUNT			·
Council - Travel	Council - Salary	DESCRIPTION		FUND 10 GENERAL FUND EXPENDITURES	Net Adjustment	Totals	APPROPRIATED SURPLUS	ADMIN FEE -REIMB MUNICIPAL SERV FUND	SALE OF SURPLUS PROP- VEHICLES	Sale of Surplus Property	Interest	Court Fines	Misc court Fines	Bailiff & Crt Security -cities	Bailiff & Crt Security	JAIL FEES - FED INMATE HOUSING	JAIL IMMIGRATIONS - SCAAP GRANT	JAIL FEES - CONTRACT W/UDOC	JAIL FEES -CONDIITON OF PROBATION	JAIL PHONE COMMISSION	Jail Commissary Revenues	CACHE COUNTY SCHOOLS CONTRACT	Sheriff fees	Clerk Fees	Logan City Schools 21st Century Grant	Grants - Weed Dept	Fed Citizens Corps - CERT Grant	St & Local Assist Grant - Civ Def	Mineral Revenue Sharing 25% monies	Penalties and Interest	DESCRIPTION			FUND 10 GENERAL FUND REVENUES
12,020	45,174	Current Budget				1	(1,651,196)	(330,104)	(20,000)	(5,900)	(650,000)	(110,000)	I	(276,000)	I	(1,095,000)	(30,000)	(1,053,000)	(330,000)	(103,000)	(161,000)	(142,000)	(71,000)	(23,500)	(11,000)	(15,000)	·	(18,000)	(30,000)	(75,000)	Budget	Current	_	
2,000	1,000	Increase DEBIT	Recommended			645,250	137,150				79,600	7,000		157,500		50,000		132,000		20,000	40,000			4,500	11,000	5,000		1,500			DEBIT	Decrease	Recommended	
		Decrease CREDIT	ł		1	(605,202)		(106,646)	(25,000)	(69,202)			(7,000)		(157,500)		(18,000)		(60,000)			(27,914)	(26,000)				(5,940)		(77,000)	(25,000)	CREDIT	Increase		¢
14,020	46,174	Amended Budget	•		40,048		(1,514,046)	(436,750)	(45,000)	(75,102)	(570,400)	(103,000)	(7,000)	(118,500)	(157,500)	(1,045,000)	(48,000)	(921,000)	(390,000)	(83,000)	(121,000)	(169,914)	(000,76)	(19,000)	1	(10,000)	(5,940)	(16,500)	(107,000)	(100,000)	Budget	Amended		
Adjust to match actual needs	Adjust to match actual needs	Reason for Change					Adjust revenue estimate	Adjust revenue estimate	SALE OF 2 MOTORCYCLES	Cache Title Land Sale \$69,202	Adjust revenue estimate	Adjust revenue estimate	Adjust revenue estimate	to recognize state reimbursements	to recognize state reimbursements	Adjust revenue estimate	Adjust revenue estimate	Adjust revenue estimate	Adjust revenue estimate	Adjust revenue estimate	Adjust revenue estimate based on	Adjust revenue estimate	Adjust revenue estimate based on	Adjust revenue estimate	Not passed thru from Schools	ADJUST GRANTS TO ACTUAL	to recognize grant payments	adjust to contract amount	School Trust lands revenues	Adjust to actual estimated	Reason for Change			

1

budget hearing - 12/09/08 5:45pm

Page 1 of 8

×

v

10-4135-253 10-4135-230 10-4134-699 10-4134-606 10-4131-699 10-4131-250 10-4125-200 10-4112-699 10-4136-215 10-4136-210 10-4136-130 10-4136-110 10-4135-699 10-4135-620 10-4135-311 10-4135-130 10-4135-120 10-4134-130 10-4134-110 10-4131-620 10-4131-110 10-4136-31 10-4136-310 10-4136-699 10-4136-280 10-4136-250 10-4135-730 10-4141-740 10-4141-699 10-4141-31 10-4141-130 10-4141-110 10-4136-330 ACCOUNT DESCRIPTION GIS - Travel GIS - Benefits GIS - Temp Employees Executive - Equip supplies & maint Sanity Exams COUNCIL - A&C ALLOC GIS - Improvements GIS - A&C ALLOC **GIS - Misc Services** GIS - Software GIS - Non Capitalized equipment HUMAN RESOURCES - A&C ALLOC Human Resources - Employee Satety Bonus Human Resources - Benefits Human Resources - Salary **EXECUTIVE - A&C ALLOC** Executive - misc services Exec - Salary Auditor - Non capitalized Auditor - Salary ITS - Software ITS - Prof & Tech ITS -Telephone **ITS** -Supplies & Maint **ITS - Software Subscriptions & Licenses** ITS - Subscriptions & Memberships **ITS** - Benefits ITS - Salary Auditor - Capitalized Equip AUDITOR - A&C ALLOC Auditor - Software ITS - A&C ALLOC ITS - Education & Training Current Budget (232,398) 172,267 116,241 155,525 (501,381 (39,411) (12,234 172,636 60,170 34,469 77,094 34,000 60,170 (38,278 11,000 17,500 69,000 9,000 15,000 30,000 12,000 5,000 8,000 5,410 3,820 21,313 12,000 8,000 3,000 5,000 5,000 5,000 8,800 Increase DEBIT 14,000 6,000 5,000 3,000 5,000 4,000 6,000 12,350 1,000 1,933 1,000 1,021 4,500 5,000 930 700 Decrease CREDIT (14,000) (14,000) (2,000 (3,000 (1,000 (3,000 (3,000) (3,000) (1,000) (4,000 (8,000 (7,347) (2,000) (3,000) (3,000) (3,500) (6,000) Amended Budget (231,698) (160,286) (508,728) 160,525 130,241 83,094 (11,304) 59,170 177,267 63,170 (37,478) 38,469 (37,257) 12,000 15,000 15,311 16,500 74,000 20,000 000,6 2,410 10,000 12,000 27,000 6,000 2,000 1,000 3,500 4,000 1,500 820 800 Adjust to match actual needs Reason for Change Adjust to match actual needs Adjust to match actual needs

Page 2 of 8

10-4142-110

Clerk - Salary

92,207

2,000

94,207

Adjust to match actual needs

FUND 10 GENERAL FUND EXPENDITURES

Recommended

FUND 10 GENERAL FUND EXPENDITURES

į

Ì

ł

10-4210-740 10-4211-110	10-4210-699	10-4210-620	10-4210-481	10-4210-280 10-4210-290	10-4210-251	10-4210-240	10-4210-230	10-4210-130	10-4210-120	10-4210-115	10-4210-110	10-4191-699	10-4191-200	10-4160-699	10-4160-270	10-4160-130	10-4160-120	10-4160-110	10-4151-699	10-4150-699	10-4149-130	10-4149-110	10-4148-130	10-4148-110	10-4147-699	10-4147-130	10-4147-110	10-4145-699	10-4145-110	10-4144-699	10-4143-699	ACCOUNT		
SHERIFF - CAPITAL EQUIPMENT SUPPORT SERV - SALARY	Sheriff - Municipal Services Allocation	SHERIFF - MISC SERVICES	SHERIFE - SPEC SUPPL SUBSTANCE ABUSE	SHERIEF - GASOLINE SHERIEF - GASOLINE	SHERIFF - NON CAPITALIZED EQUIP	SHERIFF - OFFICE SUPPLIES	SHERIFF - TRAVEL	SHERIFF - BENEFITS	SHERIFF - TEMPORARY EMPLOYEES	SHERIFF -OVERTIME PAY	SHERIFF - SALARY	ADVERTIZING - A&C ALLOC	Advertizing	BLDG & GROUNDS - A&C ALLOC	BLDG & GRDS - Utilities	BLDG & GRDS - EMPLOYEE BENEFITS	BLDG & GRDS -TEMPORARY EMPLOYEES	BLDG & GRDS - SALARY	CENTRAL MAIL - A&C ALLOC	NON-DEPARTMENT - A&C ALLOC	VAWA -EMPLOYEE BENEFITS	VAWA - SALARY	VOCA - EMPLOYEE BENEFITS	VOCA - SALARY	SURVEYOR - A&C ALLOC	Surveyor - Benefits	Surveyor - SALARY	ATTORNEY - A&C ALLOC	Atty - Salary	RECORDER - A&C ALLOC	TREASURER - A&C ALLOC	DESCRIPTION		
254,680 874,338	(525,274)	22,383	11,217	120 000	71,300	13,278	22,000	902,738	38,773	75,400	1,601,823	(5,450)	12,200	. (69,921)	80,200	21,438	41,712	33,912	(3,175)	(62,328)	19,283	57,633	33,034	92,897	(18,819)	47,678	103,216	(96,935)	613,052	(122,180)	(225,904)	Budget	Current	Ţ
24 102	دم																															D	Inc	lecomr
24,000 102,000	164,671			45.000			2,500		8,000	12,000			5,000		10,000	317	674	1,786			1,032	5,250	1,392	6,698	18,819		4,000	673	26,000		2,153	DEBIT	Increase	Recommended
,000 000	64,671	(17,000)	(2,000)	45.000	4 000 (8,000)	(2,000)		(4,000)	8,000		(14,000)	(4,010)	5,000	(23,357)	10,000	· 317	674		(737)	•	1,032	5,250	1,392	6,698	18,819	(1,000)	4,000	673	26,000	(442)	2,153	EBIT CREDIT	rease Decrease	nended
,000 278,680 ,000 976,338			(2,000)	ъ					8,000 46,773		(14,000) 1,587,823	(4,010) (9,460)		(23,357) (93,278)	10,000 90,200				(737) (3,912)	- (62,328)	1,032 20,315	5,250 62,883	1,392 34,426	6,698 99,595		(1,000) 46,678	4,000 107,216	673 (96,262)	26,000 639,052	(442) (122,622)				nended

10-4211-115 10-4230-120 10-4230-110 10-4211-740 10-4211-620 10-4211-330 10-4211-120 10-4230-250 10-4230-240 10-4230-200 10-4230-130 10-4230-115 10-4211-140 10-4211-130 10-4230-260 10-4230-25 10-4230-230 10-4610-250 10-4610-233 10-4610-210 10-4610-120 10-4511-115 10-4450-48 10-4255-280 10-4255-25 10-4255-130 10-4255-115 10-4255-110 10-4230-740 10-4230-660 10-4230-38: 10-4230-33(10-4230-270 ACCOUNT 10-4610-482 SUPPORT SERV - MISC SERV SUPPORT SERV - UNIFORM ALLOW SUPPORT SERV - EMPLOYEE BENEFITS SUPPORT SERV - TEMP EMPLOYEES SUPPORT SERV - OVERTIME PAY DESCRIPTION SUPPORT SERV - CAPITALIED EQUIP SUPPORT SERV - EDUCATION & TRAINING JAIL - NON CAP. EQUIP JAIL - OFFICE SUPPLIES JAIL - TRAVEL JAIL - MISC SUPP & SERV JAIL - TEMPORARY EMPLOYEES JAIL - OVERTIME PAY JAIL - SALARY **EMERG MGT - TELEPHONE EMERG MGT - NON CAPITALIZED EQUIP EMERG MIGT - EMPLOYEE BENEFITS EMERG MGT - OVERTIME PAY EMERG MGT - SALARY** JAIL - CAPITALIZED EQUIPMENT JAIL - PROF & TECH JBI JAIL - MEALS JAIL - EDUCATION & TRAINING JAIL - UTILITIES JAIL - BLDG & GRDS JAIL - EQUIP SUPP & MAINT JAIL - BENEFITS Extension - Equip Supply & Maint Extension - temp employees Fairgrounds - Overtime Extension - Special Grant Expense Extension - 4H STAFF Assistant Extension - Subscriptions & membership Weed Dept - Utah Idaho Co-op Current Budget 2,711,148 1,525,397 143,006 481,070 161,323 87,000 554,400 25,801 63,206 17,200 235,000 32,000 69,000 36,322 20,000 20,933 13,000 29,052 57,029 32,681 69,288 18,000 37,296 15,150 6,000 12,500 5,000 25,429 5,000 7,000 1,800 1,200 1,336 8,510 Recommended Increase DEBIT 25,000 63,000 26,000 10,500 11,000 9,000 4,080 2,000 3,000 2,300 2,000 5,000 1,500 1,000 1,000 1,000 Decrease CREDIT (14,000) (10,000) (10,500) (11,000) (40,000) (15,000 (3,000 (3,000) (4,000) (4,000 (6,000) (7,000) (5,000) (1,564) (1,336 (500) (900) (400) Amended Budget 2,774,148 1,518,397 137,006 507,070 150,823 514,400 96,000 240,000 10,000 54,000 17,000 27,296 27,801 13,200 54,052 22,322 67,529 20,000 28,000 74,206 10,150 34,181 73,368 9,933 23,865 13,500 8,300 6,000 8,000 8,000 8,010 800 006 Adjust to match actual needs MOVE TO CAP EQUIP Adjust to match actual needs Reason for Change Adjust to match actual needs UNDERWATER METAL DETECTOR Adjust to match actual needs Adjust to match actual needs Adjust to match actual needs TO PURCHASE RECORDER FOR JAIL Adjust to match actual needs Adjust to match actual needs

FUND 10 GENERAL FUND EXPENDITURES

Page 4 of 8

15-4147-699 15-4151-699	15-4147-120	15-4145-699	15-4144-699	15-4143-699	15-4141-699	15-4136-699	15-4135-699	15-4134-699	15-4131-699	15-4112-699	ACCOUNT						10-4960-605	10-4960-530	10-4621-650	10-4621-620	10-4621-481	10-4621-130	10-4621-115	10-4620-290	10-4620-250	10-4620-240	10-4620-130	10-4620-120	10-4620-115	10-4610-624	10-4610-623	ACCOUNT		
SURVEYOR - A&C ALLOC CENTRAL MAIL - A&C ALLOC	SURVEYOR - TEMP EMPLOYEES	ATTORNEY - A&C ALLOC	RECORDER - A&C ALLOC	TREASURER - A&C ALLOC	AUDITOR - A&C ALLOC	ITS - A&C ALLOC	GIS - A&C ALLOC	HUMAN RESOURCES - A&C ALLOC	EXECUTIVE - A&C ALLOC	COUNCIL - A&C ALLOC	DESCRIPTION		FUND 15 ASSESSING & COLLECTING FUND EXPENDITURES		Net Adjustment	Totals	MERIT MARKET INCREASES	Tax Anticipation Interest	County Rodeo - Special Rodeo Events	County Rodeo - Misc. Expense	County Rodeo - Queen Contest Expense	County Rodeo - benefits	County Rodeo - overtime	County Fair - Prize Money & Trophy	County Fair - Equip supplies & maint	County Fair - Office Expense	County Fair - Employee Benefits	County Fair - temporary employees	County Fair - overtime	contract with USU for Horticultural Agent	Contract with USU for Secretary	DESCRIPTION		
18,037 3,175	782	96,935	122,180	225,904	172,636	501,381	232,398	39,411	38,278	12,234	Budget	Current	_			1	488,834	I	6,000	3,000	2,000	589	1,000	34,000	18,100	525	1,027	500	2,796	23,644	34,583	Budget	Current	R
737											DEBIT	Increase	-			748,552		40,400	1,915	353	1,000	424	1,481							6,200	7,000	DEBIT	Increase	Recommended
(18,037)	(782)	(673)	442	(2,153)	(12,350)	7,347	(700)	(1,933)	(1,021)	(930)	CREDIT	Decrease		1		(788,600)	(488,834)							(3,200)	(643)	(207)	(250)	(187)	(686)			CREDIT	Decrease	
- 3,912	I	96,262	122,622	223,751	160,286	508,728	231,698	37,478	37,257	11,304	Budget	Amended		1	(40,048)		ı	40,400	7,915	3,353	3,000	1,013	2,481	30,800	17,457	318	777	313	2,110	29,844	41,583	Budget	Amended	
Adjust to match actual needs Adjust to match actual needs	Adjust to match actual needs	Reason for Change						Adjust to match actual needs	Adjust to match actual needs	Adjust to match actual needs	Adjust to match actual needs	Adjust to match actual needs	Adjust to match actual needs	Adjust to match actual needs	Adjust to match actual needs	Adjust to match actual needs	Adjust to match actual needs	Adjust to match actual needs	Adjust to match actual needs	Adjust to match actual needs	Adjust to match actual needs	Adjust to match actual needs	Reason for Change											

FUND 10 GENERAL FUND EXPENDITURES

Page 5 of 8

	20-4241-310 20-4241-740	20-4241-280	20-4241-110	20-4210-699	20-4180-310	20-4180-230	20-4180-130	20-4180-120	20-4180-110	ACCOUNT						20-34-19000	20-34-13000	20-32-10000	20-31-30000	ACCOUNT						15-4960-605	15-4800-992	15-4191-699	15-4160-699	ACCOUNT			
	Bldg Inspect - prof & tech Bldg Inspect - capitalized equipment FUND 20 MUNICIPAL SERVICES FUND EXPENDITURES	Bldg Inspect - telephone	Bldg Inspection - salary	Sheriff - Municipal Services Allocation	Zoning - Prof & Tech	Zoning - Travel	Zoning - benefits	Zoning - Temporary Employees	Zoning - Salary	DESCRIPTION			FUND 20 MUNICIPAL SERVICES FUND EXPENDITURES	Net Adjustment	Totals	Building Fee Other	Zoning & Subdivision Fees	Business Licenses	Sales & Use Tax	DESCRIPTION			FUND 20 MUNICIPAL SERVICES FUND REVENUES	Net Adjustment	Totals	MISCELLANEOUS - market adj pool	CONTRIBUTIONS -A&C fund reserve	ADVERTIZING - A&C ALLOC	BLDG & GROUNDS - A&C ALLOC	DESCRIPTION			FUND 15 ASSESSING & COLLECTING FUND EXPENDITURES
	5,000 25,000	4,000	203,719	525,274	8,000	6,000	67,328	11,083	112,743	Budget	Current		IDITURES		1	(15,000)	(55,000)	(12,000)	(720,000)	Budget	Current	R	IUES		1	83,873	73,249	5,450	69,921	Budget	Current	R	(PENDITURES
Recommended			000,6						11,000	DEBIT	Increase	Recommended			145,000				145,000	DEBIT	Decrease	Recommended			114,663		86,559	4,010	23,357	DEBIT	Increase	Recommended	
	(5,000) (1,000)	(1,000)		(164,671)	(2,000)	(1,000)	(1,300)	(2,500)		CREDIT	Decrease			1	(37,000)	(23,000)	(10,000)	(4,000)		CREDIT	Increase			1	(114,663)	(83,873)				CREDIT	Decrease		
	- 24,000	3,000	212,719	360,603	6,000	5,000	66,028	8,583	123,743	Budget	Amended			108,000		(38,000)	(65,000)	(16,000)	(575,000)	Budget	Amended			1		1	159,808	9,460	93,278	Budget	Amended		
	Adjust to match actual needs Adjust to match actual needs	Adjust to match actual needs	Adjust to match actual needs	Adjust to match actual needs	Adjust to match actual needs	Adjust to match actual needs	Adjust to match actual needs	Adjust to match actual needs	Adjust to match actual needs	Reason for Change				108,000 DECREASE OF FUND REVENUES		Adjust to match actual needs	Adjust to match actual needs	Adjust to meet actual needs	Adjust to meet actual needs	Reason for Change						Adjust to match actual needs	Adjust to match actual needs	Adjust to match actual needs	Adjust to match actual needs	Reason for Change			

Page 6 of 8

ų

'n

	24-4973-110	24-4971-130	24-4971-120	24-4971-110	24-4970-130	24-4970-110	ACCOUNT						24-38-99000	24-38-90000	24-38-43000	24-38-31000	24-34-51000	24-33-45000	24-33-15301	24-33-15207	24-33-15103	24-33-17000	ACCOUNT							20-4960-605	20-4800-990	20-4253-290	20-4253-120	ACCOUNT	
FUND 24 COUNCIL ON AGING FUND EXPENDITURES	SALARY	EMPLOYEE BENEFITS	TEMPORARY EMPLOYEES	SALARY	EMPLOYEE BENEFITS	SALARY	DESCRIPTION			FUND 24 COUNCIL ON AGING FUND EXPENDITURES	Net Adjustment	Totals	Approp Surplus - RSVP	Approp Surplus	Contributions - MOW	Contributions - Vehicle	Tours & trips	State Grant - CDBG	Access Mandated - State Services	HDM-State Home Delivered C-2	CMM - USDA Cash in Lieu C-1	Fed Grant - 5310 Grant	DESCRIPTION			FUND 24 COUNCIL ON AGING FUND REVENUES		Net Adjustment	Totals	Merit / Market Adjustments	Administration fee to general fund	Animal Control - gasoline	Animal Control - temp salary	DESCRIPTION	
DITURES	17,938	24,103	5,745	41,449	46,897	86,463	Budget	Current		DITURES		1	1	(28,500)	(86,000)	ı	(28,000)		(27,843)	(48,654)	ı	1	Budget	Current		JES		1		58,544	330,104	6,000	11,408	Budget	Current
	856	180	133	1,107	1,205	2,023	DEBIT	Increase	Recommended			27,000					27,000						DEBIT	Decrease	Recommended				129,015		106,646	2,000	369	DEBIT	Increase
							CREDIT	Decrease			I	(77,838)	(2,713)	(2,099)	(3,608)	(1,300)		(10,000)	(6,386)	(4,000)	(7,500)	(40,232)	CREDIT	Increase					(237,015)	(58,544)				CREDIT	Decrease
	18,794	24,283	5,878	42,556	48,102	88,486	Budget	Amended			(50,838)		(2,713)	(30,599)	(89,608)	(1,300)	(1,000)	(10,000)	(34,229)	(52,654)	(7,500)	(40,232)	Budget	Amended			1	(108,000)		1	436,750	8,000	11,777	Budget	Amended
	Adjust to match actual needs	Reason for Change						to balance merit increaseses &	Adjust to match actual needs	Adjust to match actual needs	Donation made for MOW Truck	reduce to actual	CDBG for Nutrition vehicle	Adjust to match actual needs	Adjust to match actual needs	Adjust to match actual needs	80% of bus asset	Reason for Change					(108,000) OVERALL DECREASE TO FUND		Adjust to match actual needs	Adjust to match actual needs	Adjust to match actual needs	Adjust to match actual needs	Reason for Change						

Recommended

Page 7 of 8

4

	50,838	1			Net Adjustment	
		(37,726)	88,564	f	Totals	
Adjust to match actual needs	6,800		400	6,400	Access - Utilities	24-4974-270
Adjust to match actual needs	7,700		1,200	6,500	Access - Transportation	24-4974-250
Adjust to match actual needs	4,800		600	4,200	Access - supplies	24-4974-240
UDOT Fed Funds Bus Grant	50,290		50,290	ı	Center - Capitalized equipment	24-4971-740
Transfer for UDOT Bus match	I	(10,000)		10,000	Center - Misc Services	24-4971-610
Adjust to match actual needs	1,360	(22,640)		24,000	Center - Recreatonal Supplies & Services	24-4971-331
Adjust to match actual needs	6,700		600	6,100	Center - UTILITIES	24-4971-270
Adjust to match actual needs	9,450		450	9,000	Center - Supplies	24-4971-240
CDBG Meals Vehicle Grant	14,099		14,099	1	Nutrition - Capitalized equipment	24-4970-740
Adjust to match actual needs	74,300		2,300	72,000	Nutrition - US Foods	24-4970-383
Adjust to match actual needs	13,400		400	13,000	Nutrition - food supplements	24-4970-382
Adjust to match actual needs	64,500		4,500	60,000	Nutrition - meals	24-4970-381
Adjust to match actual needs	11,100		600	10,500	Nutrtition - utilities	24-4970-270
Adjust to match actual needs	7,600		600	7,000	Nutritiion - bldg & grounds	24-4970-260
Adjust to match actual needs	17,400	(1,600)		19,000	Nutrition - HDM Supplies & Maint	24-4970-255
Adjust to match actual needs	10,150		450	9,700	Nutrition - supplies	24-4970-240
Adjust to match actual needs	368	(386)		754	EMPLOYEE BENEFITS	24-4975-130
Adjust to match actual needs	4,811	(3,100)		7,911	TEMPORARY EMPLOYEES	24-4975-120
Adjust to match actual needs	21,768		2,251	19,517	EMPLOYEE BENEFITS	24-4977-130
Adjust to match actual needs	8,021		1,021	7,000	TEMPORARY EMPLOYEES	24-4977-120
Adjust to match actual needs	42,293		295	41,998	SALARY	24-4977-110
Adjust to match actual needs	23,452		345	23,107	EMPLOYEE BENEFITS	24-4974-130
Adjust to match actual needs	41,422		802	40,620	SALARY	24-4974-110
Adjust to match actual needs	12,484		1,857	10,627	EMPLOYEE BENEFITS	24-4973-130
Reason for Change	Budget	CREDIT	DEBIT	Budget	DESCRIPTION	ACCOUNT
	Amended	Decrease	Increase	Current		

J,


ı

Page 8 of 8

÷

CACHE COUNTY CORPORATION Development Services Department

JOSH RUNHAAR, AICP DIRECTOR/ ZONING ADMINISTRATOR PAUL BERNTSON CHIEF BUILDING OFFICAL



Page 1 of 1

179 North Main, Suite 305 Logan, Utah 84321 ♦ (435)755-1630 ♦ Fax (435)755-1987

Memorandum

To: Cache County Council

From: Josh Runhaar, Development Services Director & Zoning Administrator Date: December 2, 2008

Subjects: Development Services Agenda Items

A request for the County Council to place the following on the December 9th Agenda:

ITEM FOR INITIAL CONSIDERATION

The Hideout at Scare Canyon – Barry Swartz is requesting a 49-lot subdivision on 2,169.07 acres of property in the Forest Recreation (FR-40) Zone located in Scare Canyon.

Recommended Findings of Fact: Four (4)

Recommended Conditions of Approval: Eleven (11)

Planning Commission Recommendation: Approve with Conditions (5-0)

CACHE COUNTY CORPORATION DEVELOPMENT SERVICES DEPARTMENT

Project Name:	The Hideout at Scare Canyon	
Agent:	Barry Swartz, Hideout, LLC	
Request:	49-Lot Subdivision	
Type of Action:	Recommend Approval	
Current Zoning:	Forest Recreation (FR-40)	Paradise
Project Address:	Scare Canyon Area	
Staff Recommendat	ion: Approval with Conditions	
Tax ID:	16-088-0003 16-093-0004	
	16-078-0001 16-078-0002	
	16-093-0009 16-098-0005	
Surrounding Uses:	North – Forest/Seasonal Cabins	
	South – Forest/Seasonal Cabins	
	East – Forest/Seasonal Cabins	
	West-Forest	
Reviewed by:	Jay Baker, Associate Planner II 4	NORTH/ / / / / / / / / / / / / / / / /

PURPOSE: To recommend approval to the County Council for the Hideout at Scare Canyon Subdivision.

PROJECT SUMMARY

The project is located in the Scare Canyon area approximately 11 miles east of Paradise Town in the Forest Recreation Zone (FR-40). There are a total of 49 proposed lots and two neighborhood parks. As required in the FR-40 Zone all proposed lots are a minimum of 40 acres. Only seasonal dwellings are allowed in the FR-40 Zone. As such the level of service required from the County is less than that required for year-round residences.

On 2 October 2008 the Planning Commission approved the preliminary plat for the proposed development. At the public meeting the four main issues discussed included road width and surfacing requirements, fencing and its effect on wildlife, fire protection, and how the declaration of protective covenants would address these issues.

Access:

- Access from County Roads Ant Flat Road and Rocky Ridge Road is adequate for seasonal dwellings.
- Roads maintained by the Scare Canyon Ranch Association and used by this development will be maintained jointly by the two developments.
- All lots in the subdivision are proposed to be serviced by private roads. An agreement between the developer and the County Fire department regarding adequate road width for emergency vehicles has been discussed. The results of this discussion are in the attached letter from the Assistant Fire Chief.

Water & Septic:

- All culinary water will be hauled in by individual property owners.
- All lots are feasible for onsite septic systems and wells for servicing seasonal cabins.

Service Provision:

- Access for fire protection is addressed in the access section above and the attached document from the Assistant Fire Chief.
- Private drives may be constructed with a gravel surface.
- A tank for non-potable water will be constructed for fire protection as part of the development. The developer has stated that the homeowner's association (HOA) by-laws will require that all cabin owners to equip their lot with a 1,000 gallon tank for sewage disposal and fire protection. The HOA will also require a residential sprinkler system.

Staff Report for the Planning Commission meeting of November 6, 2008

- 1 -

- No garbage service is provided to this area. All landowners will be required to haul their trash out.
- No school bus service is provided to seasonal dwellings.

Sensitive Areas:

- Site Development Guidelines designate a building envelope of approximately one acre on each proposed lot. No improvements will be allowed outside the building envelope.
- All undeveloped areas should be put into a conservation easement for protection of wildlife and vegetation.

STAFF DETERMINATION

It is staff's determination that the Hideout at Scare Canyon Subdivision, a forty-nine (49) lot subdivision for property located in the Scare Canyon area, is in conformance with the Cache County Ordinance requirements for a preliminary plat. This determination is based on the following **finding of fact**:


- 1. The Hideout at Scare Canyon Subdivision has been revised and amended by the conditions of project approval to address the issues and concerns raised within the public and administrative records.
- 2. The Hideout at Scare Canyon Subdivision has been revised and amended by the conditions of project approval to conform to the requirements of Titles 16 and 17 of the Cache County Code and the requirements of various departments and agencies.
- 3. The Hideout at Scare Canyon Subdivision conforms to the Preliminary plat requirements of §16.03.030 Cache County Subdivision Ordinance.
- 4. Hideout at Scare Canyon Subdivision is compatible with surrounding land uses and will not interfere with the use and enjoyment of adjoining or area properties.

CONDITIONS OF APPROVAL

The following stipulations must be met for the development to conform to the County Ordinance and the requirements of county service providers.

- 1. The width of all proposed private roads shall be 18 feet; or 16 feet if the road services five or fewer lots.
- 2. Roads maintained by the Scare Canyon Ranch Association and used by this development shall be maintained jointly by the two developments.
- 3. The design of all private roads within the development shall be reviewed by the County Engineer for compliance with applicable codes. The proponent shall submit a full set of engineered design and construction plans. The plans shall address issues of grade, drainage, base preparation and construction, and surfacing for the road. The cost of such review shall be paid by the proponent.
- 4. The plat shall not be recorded until an agreement in regards to the Covenants, Conditions, and Restrictions is approved by the Cache County Attorney and Zoning Administrator to ensure that all private roads can be adequately funded and maintained.
- 5. Culinary water for each lot shall be hauled in by individual property owners.
- 6. A water tank common to all lots in the subdivision shall be constructed for fire protection and secondary water as part of the development.
- 7. All cabins shall be equipped with a 1,000 gallon tank for sewage disposal and fire protection.
- 8. All development, with the exception of driveways and community amenities shall be restricted to the designated building envelope on each lot.
- 9. Prior to final plat recordation adequate water rights shall be in place.
- **10.** Prior to final plat recordation the proponent shall meet all applicable standards of the Cache County Ordinance.
- 11. The Hideout shall cooperate with the County regarding public roadways as they pertain to their property.

Staff Report for the Planning Commission meeting of November 6, 2008



Staff Report for the Planning Commission meeting of November 6, 2008

This staff report is an analysis of the application based on adopted County documents, standard County development practices, and available information. The report is to be used to review and consider the merits of the application prior to and during the course of the Planning Commission meeting. Additional information may be revealed by participants at the Planning Commission meeting which may modify the staff report. The Zoning Administrator reserves the right to supplement the material in the report with additional information at the Planning Commission meeting.

Gary Roberts

(

AARON WALKER DEPUTY CHIEF

www.cachefire.net



Cache County Fire District 179 North Main Street, Suite 112 Logan, Utah 84321 Phone: 435-755-1670 Fax: 435-755-1994

September 11, 2008

Cache County Development Services Planning and Zoning 179 North Main Logan, UT 84321

RE: HideOut Subdivision Road Access and Fire Protection Requirements

On Thursday, September 4, 2008, Hyrum Fire Department Assistant Fire Chief Kevin Maughan and myself met at the development site with Mr. Barry Swartz, Director of Project Development and Mr. John Lewis, President, from Destination Eden. The purpose of the meeting was to discuss proposed access road specifications and water supply requirements for fire protection.

It was agreed that main access road widths will have at least 18 feet of drivable surface, with exceptions as listed in attached chart, and individual lot driveways be at least 12 feet in width. Turnout locations on main access roads are identified in the chart. Individual lot driveways greater than 200 feet in length will need one turn-out every 200 feet in addition to a turn-around (options for design provided in Appendix D, 2003 International Fire Code) at the end of the driveway. Turn-out width will be 10 feet minimum and 30 feet length minimum. Dead-end main access roads will have a turn-around with interior radius of 30 feet and exterior radius of 46 feet.

Each lot in the subdivision will have 1000 gallons of non-potable water available for sewage disposal and fire protection. Homeowner by-laws will require new construction structures to be equipped with an interior sprinkler system. This will reduce the possibility of total structure loss should a structure or wildland fire occur during the fire season. During the winter months, no fire protection can be provided due to lack of road access. Home water systems will be drained to prevent freezing of pipes, unless there is year-round occupancy.

When a lot owner begins construction of a building on the lot, a permanent sign (design as per homeowners association specifications) identifying the lot number will be placed at the intersection of the lot driveway and main road. Fire protection officials will be provided with keys to locked gates. This will allow for responding fire protection resources to arrive at fire site with minimal delay.

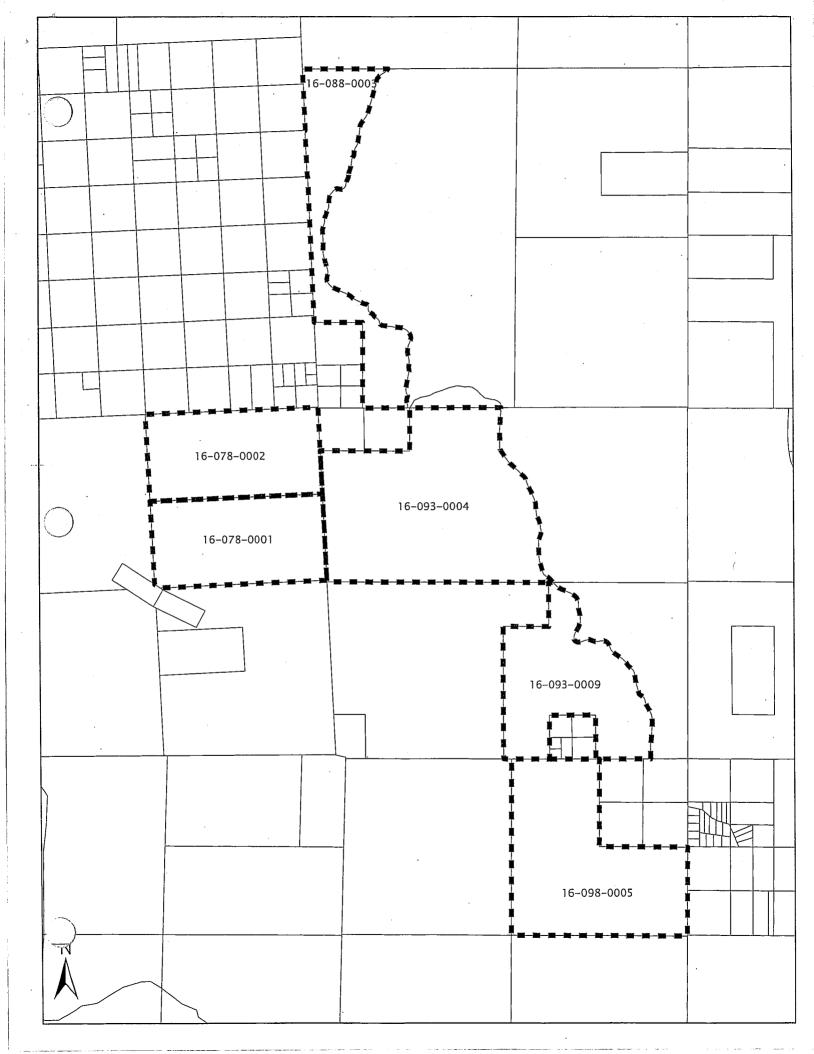
Attachments: road specifications chart preliminary plan map appendix D, 2003 IFC

Chang Letterhered Assistant Fire Chief

The Hideout at Scare Canyon Road Widths and Turnout Locations September 11, 2008

Location	Width of Driveable Surface
Road 1 from main road to access to main road at Lot 32	18 feet
Road 1 from access to main road at Lot 32 to end of Road 1	16 feet
Road 2 from main road to intersection of Road 3	18 feet
Road 2 from intersection of Road 3 to end of Road 2	16 feet
Road 3	16 feet
Road 4	16 feet
Note: Cul-de-sacs on dead end roads shall be constructed wit	h a minimum 30-foot interior
radius and a 46-foot exterior radius.	

Road Number	Approximate Turnout
·	Location
. 1	Lot 24/44
1	Lot 26/43
1	Lot 30/31
2	Lot 1/2/19
2.	Lot 9/16
2	Lot 11/15
3	Lot 5/9
3	Lot 6/10
4	Lot 38/39/42
	dimensions shall be 10-foot
wide and 30-feet long.	



RESOLUTION NO. 2008-34

A RESOLUTION APPROVING ROAD PROJECT RECOMMENDATIONS FROM CACHE COUNTY COUNCIL OF GOVERNMENTS

The Cache County Council of Cache County, State of Utah, in a regular meeting lawful notice of which has been given, finds that the road projects recommended by the Cache County Council of Governments should be approved.:

THERFORE, the Cache County Council hereby adopts the following resolution:

BE IT RESOLOVED that:

Section 1: 100 East, (300 South Logan to Providence Lane, Providence)

The 100 East Project (300 South Logan to Providence Lane, Providence) is hereby approved to the maximum funding of \$4,391.787.00.

Section 2: 200 East (1800 North to 2500 North, North Logan)

The 200 East Project (1800 North to 2500 North, North Logan) is hereby approved to the maximum funding for engineering of \$250,000.00.

Section 3: 3200 South (SR 165 to 250 West, Nibley)

The 3200 South (SR 165 to 250 West, Nibley) is hereby approved to the maximum funding of \$658,244.00.

Section 4: Effective Date

This resolution shall become effective immediately upon adoption

This resolution was adopted by the Cache County Council on the 9th day of December, 2008.

CACHE COUNTY COUNCIL

By: John A. Hansen, Chairman ATTEST: Ølerk Till N. Zolli County